Great crested newt district level **ENGLAND** licensing

Rob Cameron February 2017



New Licensing Policies

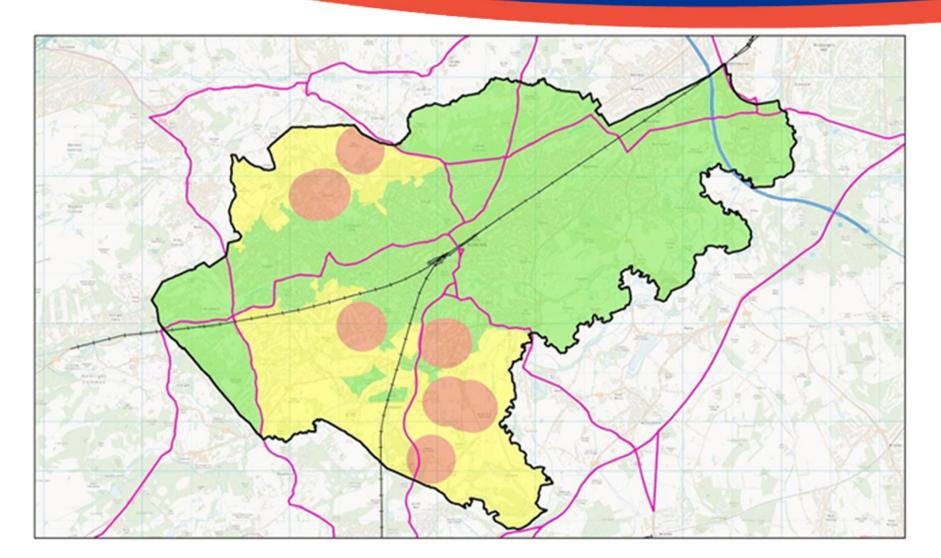


- Exclusion, trapping and translocation
- Location of habitat compensation
- Temporary habitat
- Proportionate survey/worst case scenarios



The Woking Pilot





The Woking Pilot





District licensing process



- **Up-front** survey and data collation, impact assessment, strategy and advice to LPA
- Baseline overview of GCN distribution and habitat at a whole district level
- Habitat compensation for the full impact of the development plan, ahead of the profile of impact
- Cost recouped from developers



- More influence on the planning system
- Better protection of the most important sites
- More, better, more securely protected habitat provision
- Improved knowledge of GCN status

The scale of the benefits



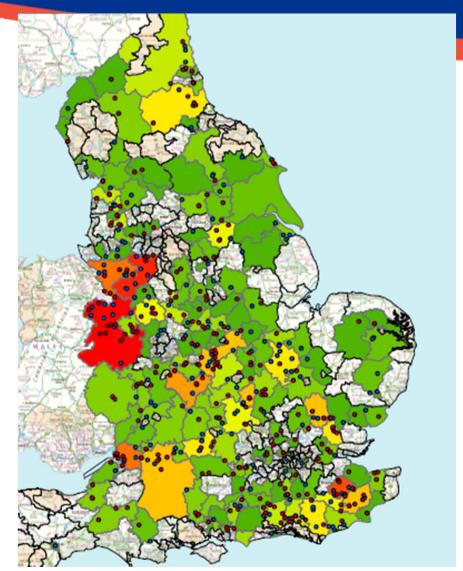
- Current cost of licensing £45 million
- Site by site GCN licensing 2015
 - Aquatic habitat net gain 1.75ha, 29 ponds
 - Terrestrial habitat net loss 738ha
 - Monitoring national baseline 350 ponds over 6 years, with no follow up secured
- Alternative delivery potential
 - Stewardship rates 6500 ponds per annum
 - Monitoring baseline 9,000 ponds +follow up funding

National roll out of district licensing



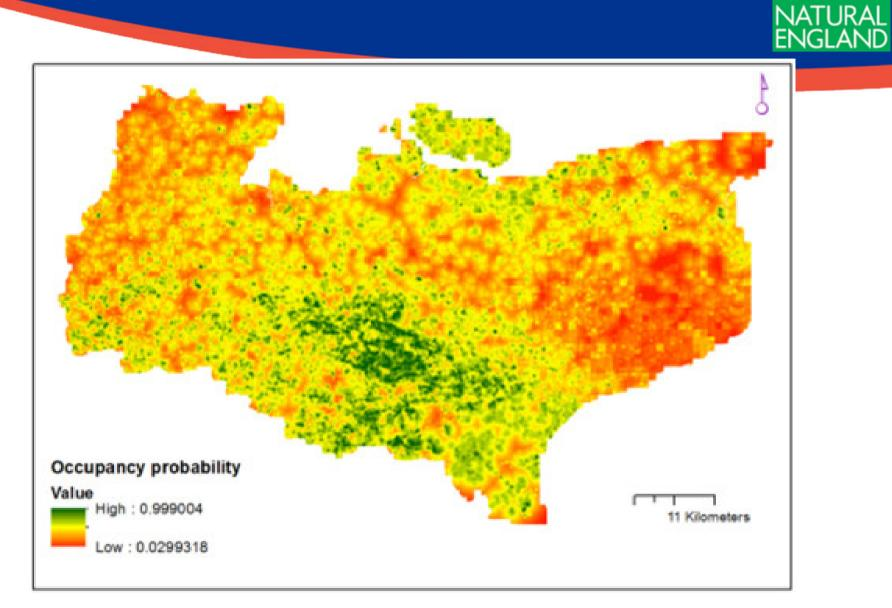
- 150 districts
- Over 3 years
- 77% of current licensing
- £7million Government investment in set up
- £18million business as usual over 10 years

GCN new licence applications 2015 and 2016



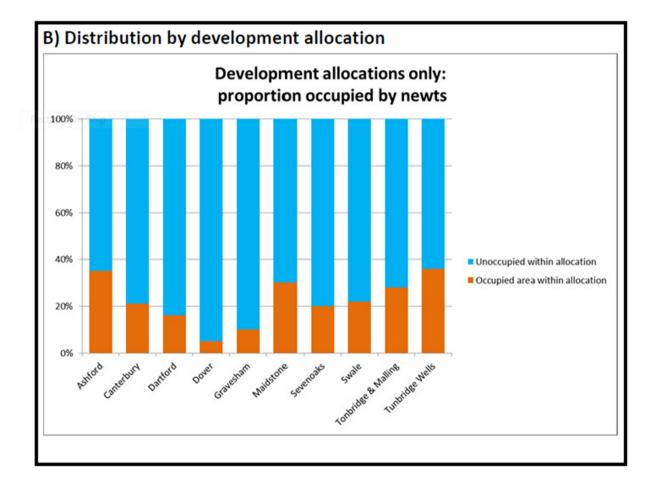
NATURAL ENGLAND

Learning still to be done – the Kent project



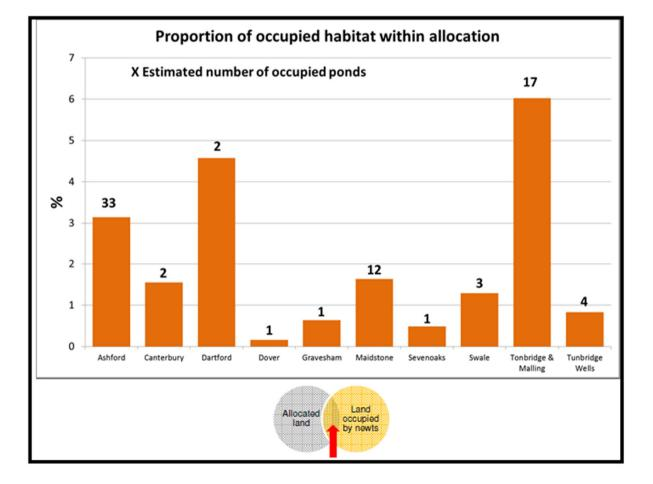
The effect of GCN on development



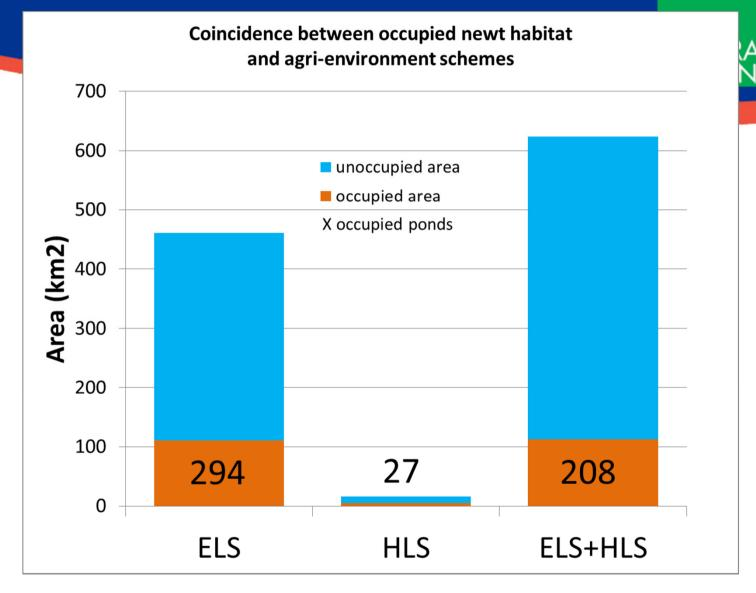


The effect of development on GCN

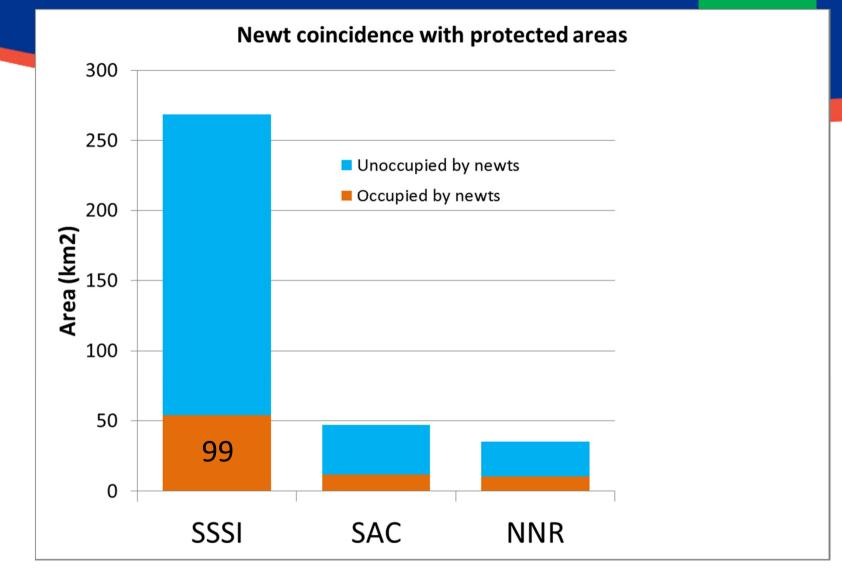




C) Coincidence with agri-environment schemes



D) Coincidence with protected areas and landscapes



The Kent project



- County conservation strategy
 - Agri-environment
 - SSSIs
 - Publicly owned land
 - Nature reserves
 - Forestry land
 - etc
- Definition of favourable conservation status
- 6 district strategies



Warwickshire

Warwickshire

- The County Council is taking the lead
- Demonstration on expanding the role of councils
- Demonstrating how it can bring an income stream into local authority ecology services

Partnership



- Data to test baselines
- Scrutiny of distribution maps
- Having your say about impacts
- Identifying habitat improvement target areas and opportunities
- Monitoring